

Government of India Ministry of Earth Sciences India Meteorological Department



Press Release Date: 16th May, 2024

Time of Issue: 1445 hours IST

Special Message: 1

Subject: Wet spell with isolated heavy to very heavy rainfall very likely to continue over south Peninsular India till 22^{nd} May, 2024.

Realised weather during past 24 hours till 0830 hours IST of today: (details in Annexure I)

Heavy to very heavy rainfall observed at isolated places over Tamil Nadu; **Heavy rainfall** at isolated places over Kerala.

Weather Systems and Forecast & Warnings: (Annexure II)

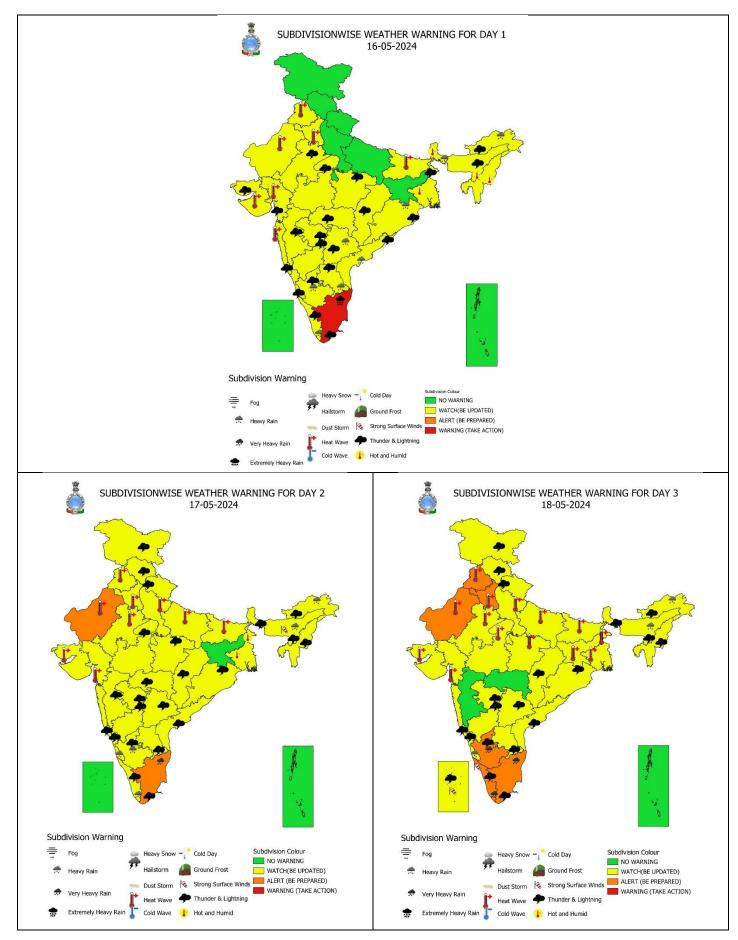
- ❖ A cyclonic circulation lies over Comorin area & adjoining south Tamil Nadu coast and a trough runs from this cyclonic circulation to Lakshadweep in lower tropospheric levels. Under their influence:
 - Fairly widespread to widespread light to moderate rainfall accompanied with **thunderstorm**, **lightning** & gusty winds (40-50 kmph) likely over Tamil Nadu, Puducherry & Karaikal, Kerala & Mahe, Lakshadweep, south Karnataka and Isolated light to moderate rainfall accompanied with **thunderstorm**, **lightning** & gusty winds (30-40 kmph) over Coastal Andhra Pradesh & Yanam, Telangana and Rayalaseema during next 7 days.
 - ➤ Isolated heavy rainfall very likely over Tamil Nadu-Puducherry-Karaikal, Kerala-Mahe; South Interior Karnataka during 16th-20th; over Coastal Karnataka 17th-19th; Coastal Andhra Pradesh, Telangana and Rayalaseema on 16th and Lakshadweep during 19th-20th May, 2024.
 - > Isolated very heavy rainfall very likely over Tamil Nadu, Puducherry & Karaikal during 17th-19th; Kerala & Mahe 18th-19th and South Interior Karnataka during 18th-20th May, 2024.
 - > Isolated extremely heavy rainfall also very likely over Tamil Nadu on 16th & 20th and Kerala on 20th May, 2024.

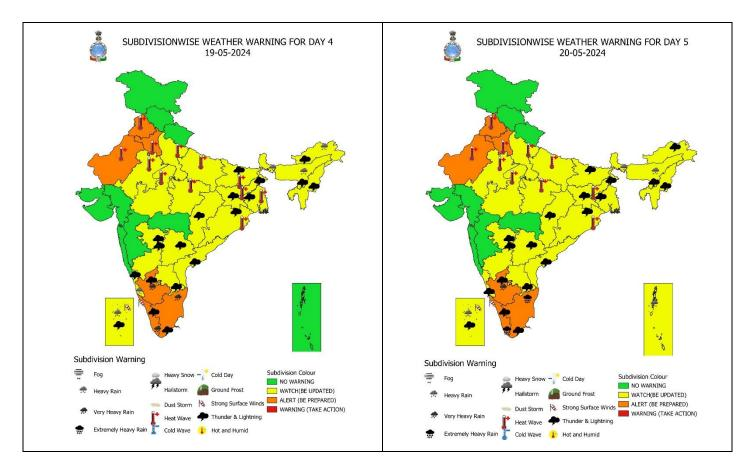
For more details, kindly refer: https://mausam.imd.gov.in/responsive/all_india_forcast_bulletin.php

Realised Rainfall during past 24 hours till 0830 hours IST of today:

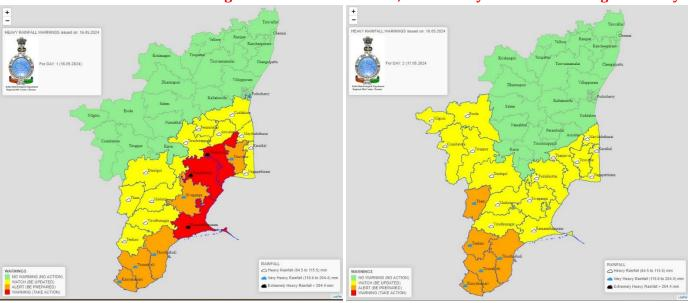
Significant amount of rainfall (in cm):

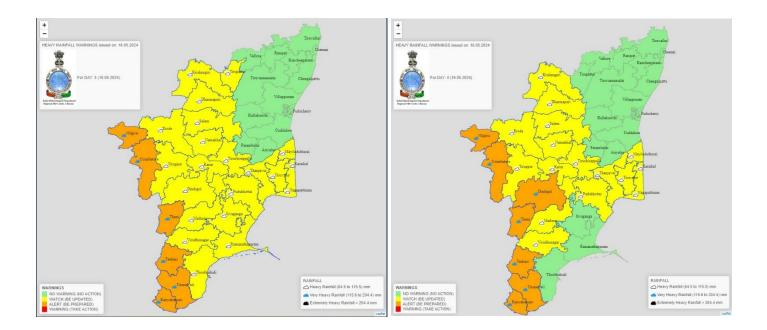
- ❖ Tamil Nadu: Pattukottai (dist Thanjavur) 16, Singampunari (dist Sivagangai) 14, Mannargudi (dist Thiruvarur) 13, Manamelkudi (dist Pudukkottai), Adiramapattinam (dist Thanjavur), Madukkur (dist Thanjavur) 11 each, Adirampatnam AWS (dist Thanjavur), Attur (dist Salem) 10 each, Mohanur (dist Namakkal), Sothuparai (dist Theni), Vadipatti (dist Madurai), Vedasandur (dist Dindigul), Tobacco Station (VDR) (dist Dindigul) 9 each, Sembanarkoil PWD (dist Mayiladuthurai), Mayiladuthurai AWS (dist Mayiladuthurai) 8 each, Tirumangalam (dist Madurai), Velankanni (dist Nagapattinam), Mettupatti (dist Madurai), Karaikal (dist Karaikal), Sathiar (dist Madurai) 7 each, Peravurani (dist Thanjavur), Thiruthuraipoondi (dist Thiruvarur), Nagapattinam (dist Nagapattinam), Andipatti (dist Madurai), Kodumudiyaru Dam (dist Tirunelveli), Kovilankulam (dist Virudhunagar) 6 each,
- ❖ **Kerala**: Urumi Aws (dist Kozhikode) 10, Ranni Aws (dist Pathanamthitta) 6, Neyyattinkara (dist Thiruvananthapuram) 5, Ottapalam (dist Palakkad) 5, Alwaye Pwd (dist Ernakulam) 5, Perumkadavila Arg (dist Thiruvananthapuram) 5, Vadakkancherry (dist Thrissur) 5, Parumbikulam (dist Palakkad) 5, Thodupuzha Arg (dist Idukki) 4, Kunnamkulam (dist Thrissur) 4,
- South Interior Karnataka: Channagiri (dist Davangere) 6, Ponnampet Pwd (dist Kodagu) 5, Kottur (dist Vijayanagara) 4,

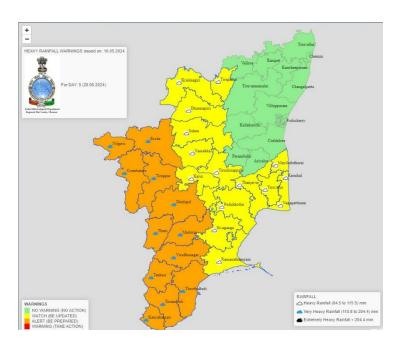




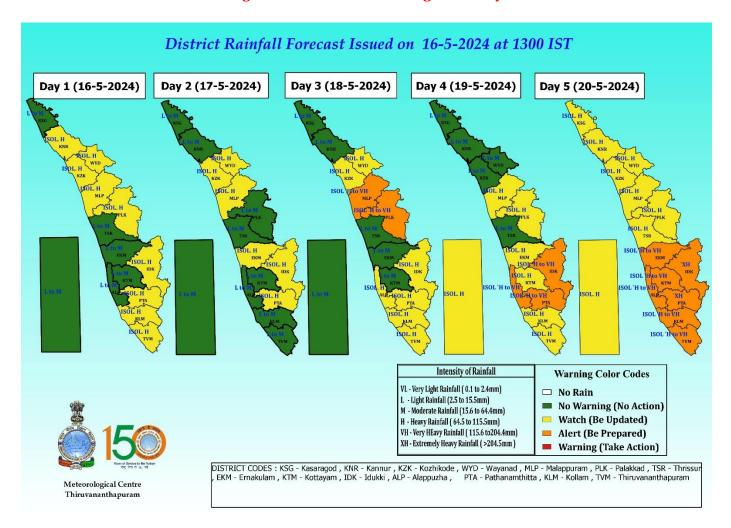
District wise Rainfall and warning Forecast for Tamil Nadu, Puducherry & Karaikal during next 5 days:







District wise Rainfall and warning Forecast for Kerala during next 5 days:



IMPACT & ACTION SUGGESTED due to very heavy rainfall/extremely falls over Tamil Nadu, Puducherry & Karaikal during 16th-20th; Kerala & South Interior Karnataka during 18th-20th May 2024.

A. Impact Expected

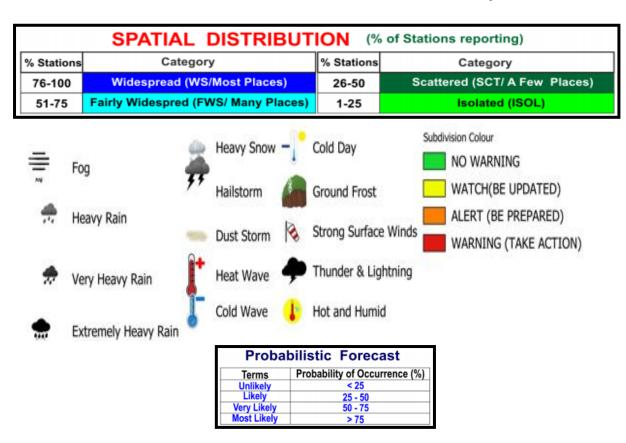
- Localized Flooding of roads, water logging in low lying areas and closure of underpasses mainly in urban areas of the above region.
- Occasional reduction in visibility due to heavy rainfall.
- Disruption of traffic in major cities due to water logging in roads leading to increased travel time.
- Minor damage to kutcha roads.
- Possibilities of damage to vulnerable structure.
- Localized Landslides/Mudslides
- Damage to horticulture and standing crops in some areas due to inundation.
- It may lead to riverine flooding in some river catchments (for riverine flooding please visit Web page of CWC)

B. Action Suggested

- Check for traffic congestion on your route before leaving for your destination.
- Follow any traffic advisories that are issued in this regard.
- Avoid going to areas that face the water logging problems often.
- Avoid staying in vulnerable structure.

Legends & abbreviations:

- **♦ Heavy Rain:**64.5-115.5mm; **Very Heavy Rain:**115.6-204.4mm; **Extremely Heavy Rain:** >204.4mm.
- ❖ Obsy: Observatory; AWS: Automatic Weather Station; dist: District: NH: National Highway; KVK: Krishi Vigyan Kendra; DVC: Damodar Valley Corporation; PTO: Part Time Office.
- **Region wise classification of meteorological Sub-Divisions:**
 - Northwest India: Western Himalayan Region (Jammu-Kashmir-Ladakh-Gilgit-Baltistan-Muzaffarabad, Himachal Pradesh and Uttarakhand); Punjab, Haryana-Chandigarh-Delhi; West Uttar Pradesh, East Uttar Pradesh, West Rajasthan and East Rajasthan.
 - Central India: West Madhya Pradesh, East Madhya Pradesh, Vidarbha and Chhattisgarh.
 - East India: Bihar, Jharkhand, Sub-Himalayan West Bengal & Sikkim; Gangetic West Bengal, Odisha and Andaman & Nicobar Islands.
 - Northeast India: Arunachal Pradesh, Assam & Meghalaya and Nagaland, Manipur, Mizoram & Tripura.
 - West India: Gujarat Region, Saurashtra & Kutch, Konkan & Goa, Madhya Maharashtra and Marathawada.
 - **South India:** Coastal Andhra Pradesh & Yanam, Telangana, Rayalaseema, Coastal Karnataka, North Interior Karnataka, South Interior Karnataka, Kerala & Mahe, Tamil Nadu, Puducherry & Karaikal and Lakshadweep.



LEGENDS

WARNING

Probabilistic Forecast

WARNING (TAKE ACTION)
ALERT (BE PREPARED)
WATCH (BE UPDATED)

Terms	Probability of Occurrence (%)
Unlikely	< 25
Likely	25 - 50
Very Likely	50 - 75
Most Likely	> 75



Heavy: 64.5 to 115.5 mm/cm * Very Heavy: 115.6 to 204.4 mm/cm*

Extremely Heavy: > 204.4 mm/cm *

When maximum temperature of a station reaches ≥40° C for plains and ≥30° C for hilly regions (a) Based on Departure from normal

1+ **Heat Wave** Heat Wave: Maximum Temperature Departure from normal 4.5° C to 6.4° C.

Severe Heat Wave: Maximum Temperature Departure from normal ≥6.5° C

(b). Based on Actual maximum temperature

Heat Wave: When actual maximum temperature ≥45°C.

Severe Heat Wave: When actual maximum temperature ≥47°C

(c). Criteria for heat wave for coastal stations When maximum temperature departure is >4.5°C from normal. Heat Wave may be described provided maximum temperature ≥37°C



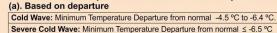
1-

Cold Wave

When maximum temperature remains 40°C

Warm Night: When minimum temperature departure 4.5 °C to 6.4 °C. Severe Warm Night: When minimum temperature departure >6.4 °C.

When minimum temperature of a station ≤10°C for plains and ≤0°C for hilly regions.



Severe Cold Wave: Minimum Temperature Departure from normal ≤ -6.5 °C

(b) Based on actual Minimum Temperature (for Plains only) Cold Wave : When Minimum Temperature is ≤ 4.0 °C

Severe Cold Wave: When Minimum Temperature is ≤ 2.0 °C

(c) For Coastal Stations

When Minimum Temperature departure is \leq -4.5 °C & actual Minimum Temperature is \leq 15 °C



When minimum temperature of a station ≤10°C for plains and ≤0°C for hilly regions Based on departure

Cold Day: Maximum Temperature Departure from normal -4.5 °C to -6.4 °C. Severe Cold Day: Maximum Temperature Departure from normal ≤ -6.5 °C



Phenomenon of small droplets suspended in air and the horizontal visibility < 1km

Moderate Fog: When the visibility between 500-200 metres Dense Fog: when the visibility between 50-200 metres Very Dense Fog: when the visibility < 50 metres



Sudden electrical discharges manifested by a flash of light (Lightning) and a sharp rumbling sound (thunder)



Dust/Sand

An ensemble of particles of dust or sand energetically lifted to great heights by a strong and turbulent wind.



Ice deposits on ground

Air temperature ≤4°C (over Plains)



A strong wind that rises suddenly, lasts for atleast 1 minute.



Very Severe: Wind speed >87 kmph





Effect of various waves in the sea over specific area





Cyclonic Storm: Wind speed 62-87 kmph (34-47 knots)

Severe Cyclonic Storm: Wind speed 88-117 kmph (48-63 knots)

Very Severe Cyclonic Storm: Wind speed 118-165 kmph (64 - 89 knots) Extremely Severe Cyclonic Storm: Wind speed 166-220 kmph (90 -119 knots)

Super Cyclone Strom: Wind speed >220 kmph (>119 knots)